

## Severe Storms Possible Sunday & Monday

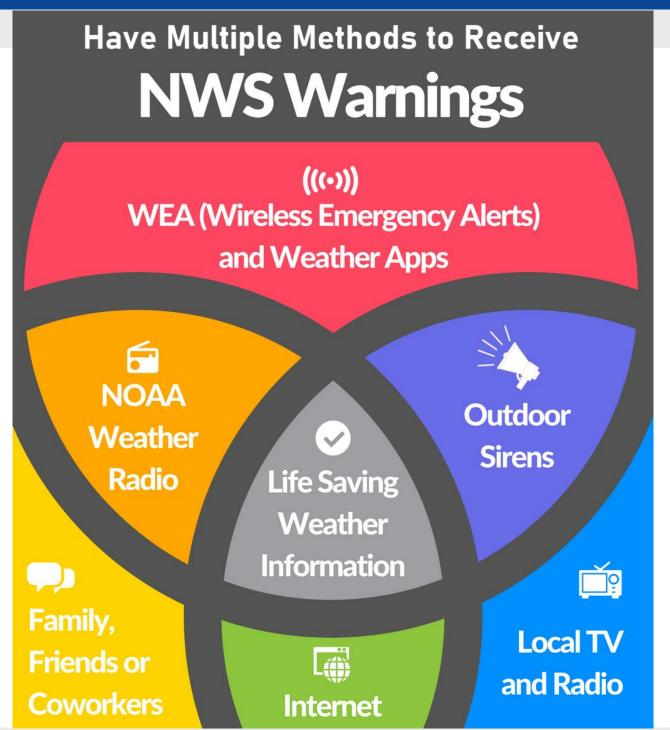
## **Key Messages**

- → Evening & overnight severe storms possible Sunday
- → Monday afternoon & evening storms could affect the PM commute
- → Several rounds of heavy rain from storms could lead to isolated flash flooding.
- → The greatest risk will be over southeast Nebraska & southwest Iowa Sunday & Monday

### **Overall Forecast Confidence**







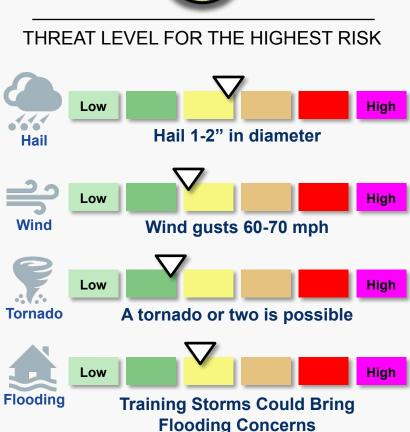


## Today's Severe Storm Potential

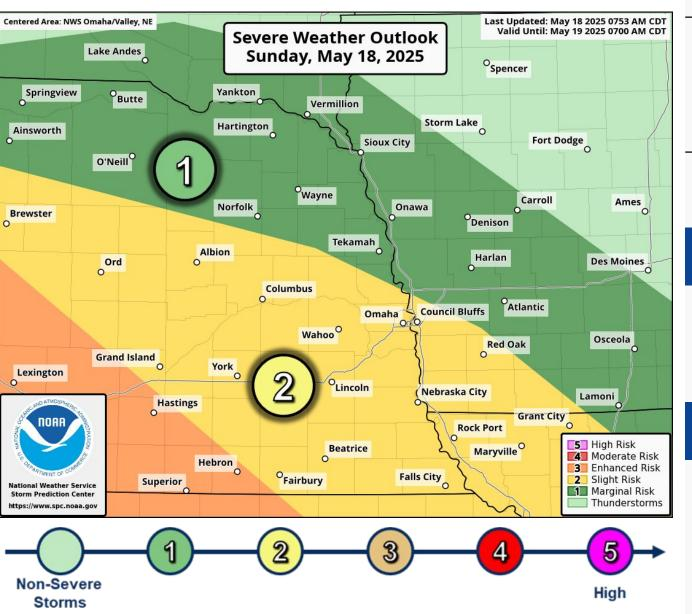
#### **Threat Assessment**

#### **HIGHEST LOCAL RISK**





### **Severe Weather Outlook**



#### What to Know

- There is a **60-90%** chance of thunderstorms; **15-30%** chance of an individual storm being severe.
- → The primary threat area could still shift north or south.

### Timing of Greatest Threat



7 PM to 4 AM

#### What To Do







Have Multiple Ways to Receive Warnings

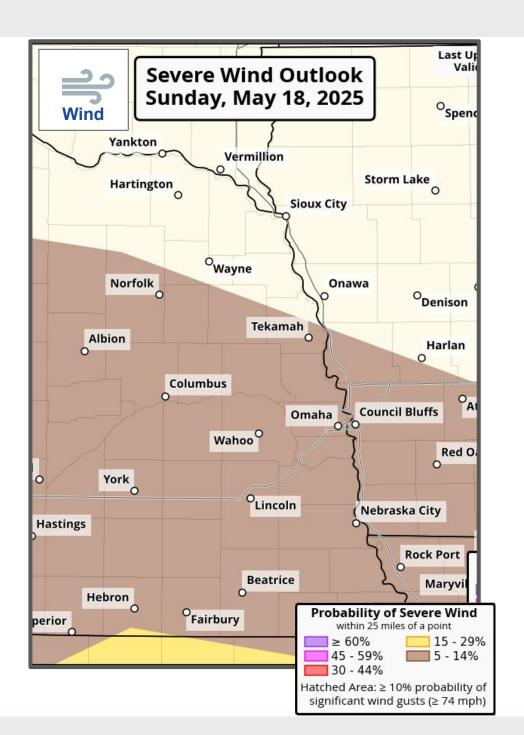


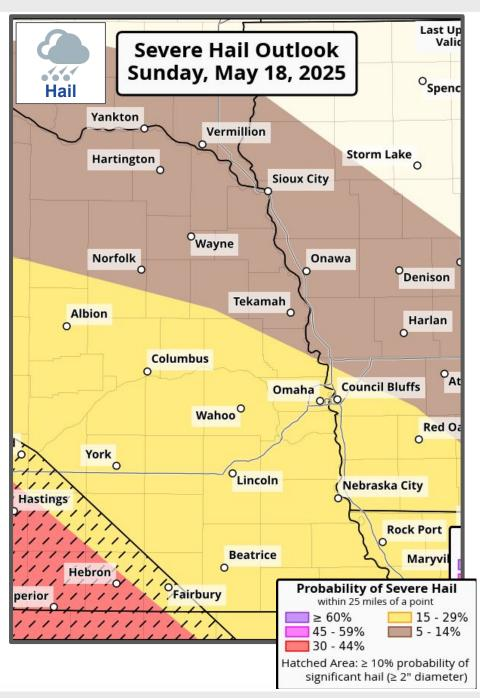
National Weather Service Omaha/Valley, NE



## Severe Storm Hazards - Sunday









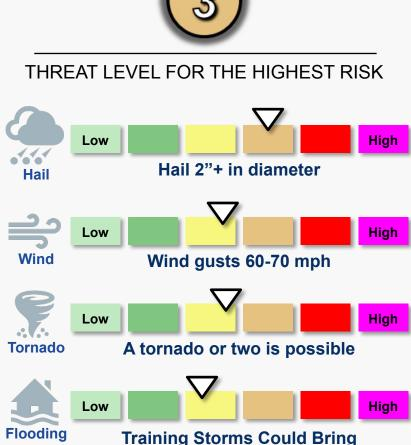


## Monday's Severe Storm Potential

#### **Threat Assessment**

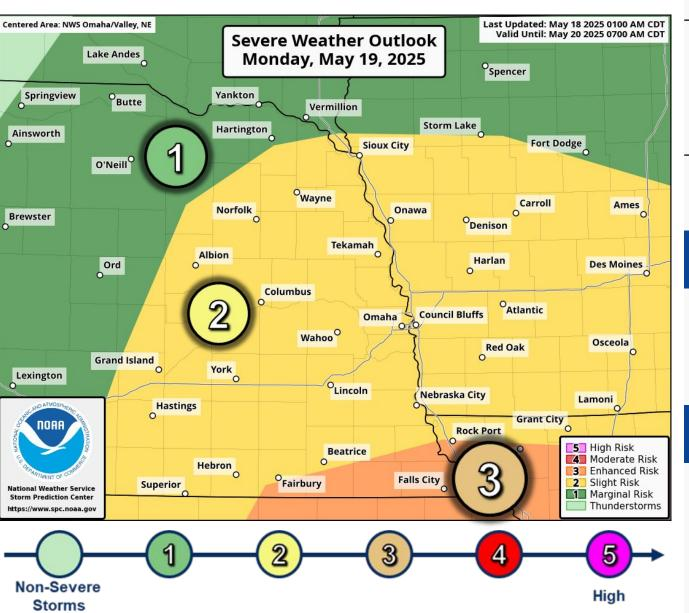
#### **HIGHEST LOCAL RISK**





**Flooding Concerns** 

## **Severe Weather Outlook**



#### What to Know

- There is a 60-90% chance of thunderstorms; 15-40% chance of an individual storm being severe.
- → Morning showers and storms could impact the afternoon threat.

### Timing of Greatest Threat



#### What To Do







Have Multiple Ways to Receive Warnings

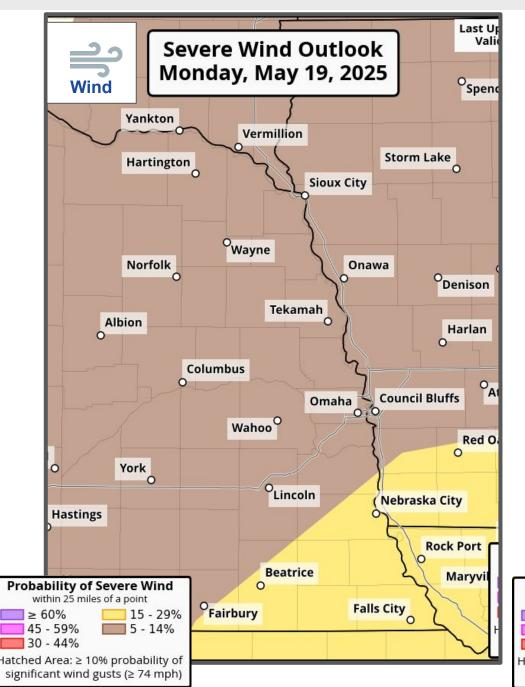


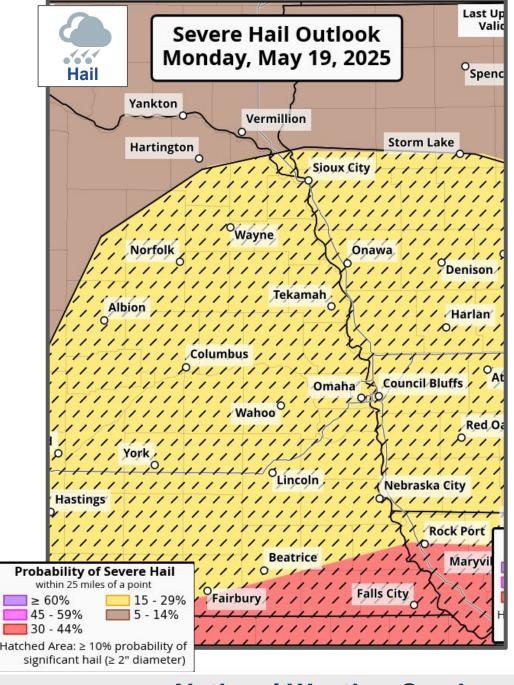
National Weather Service Omaha/Valley, NE



# Severe Storm Hazards - Monday

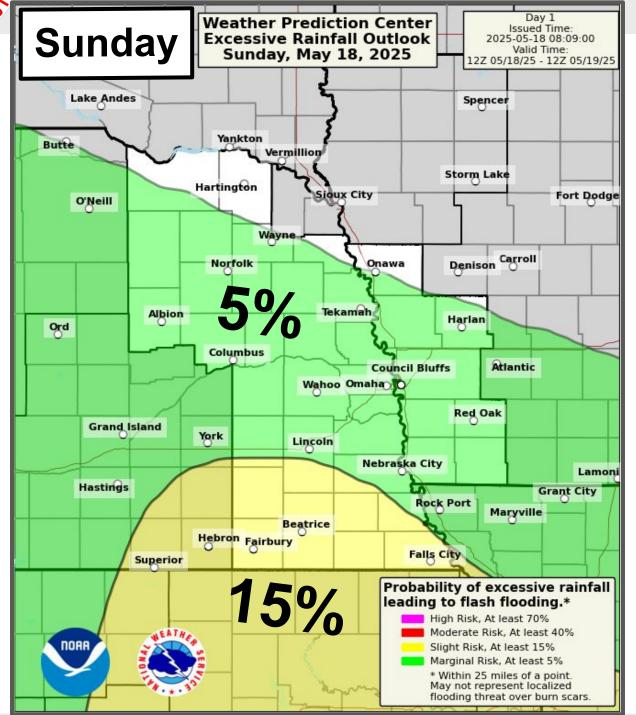


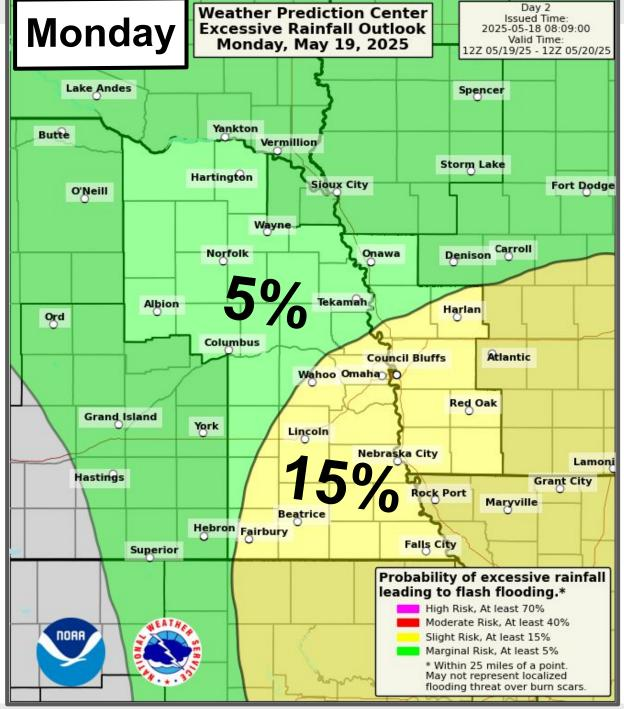






# Flash Flooding Probability







National Weather Service Omaha/Valley, NE



# Safety and Resources





#### **Additional Resources**

- → NWS Omaha Web Page
- → NWS Omaha Weather Story Graphics
- → Hourly Forecasts for a Point

- → Severe Weather Outlooks
- → Excessive Rainfall Outlooks
- → Severe Weather Safety



### **FACEBOOK**

facebook.com/nwsomaha

X

@NWSOmaha

**EMAIL** 

nws.omaha@noaa.gov

**MOBILE APP** 

**mPING** 

**EASY ONLINE FORM** 

inws.ncep.noaa.gov/report/

